		MARION COUNTY BOARD OF COMMISSIONERS				
M C O R	larion County	Board	Session	Agenda	Review	Form

Meeting date: March 27, 2019							
Department: Public Works		Agenda Planning Date: March 21, 2		March 21, 2019	Time required:	5 min.	
Audio/Visual aids Powerpoint							
Contact:	Kent Inma	n		Phone:	503-373-4316		
Department Head Signature: Biran Micholas							

TITLE	Public hearing to consider vacating a portion of Phipps Lane NE.
lssue, Description & Background	On February 27, 2019, in Order No. 19-032, the Marion County Board of Commissioners scheduled a public hearing for March 27, 2019, to consider vacating the dead end portion of Phipps Lane NE, North of Glendale Avenue NE, pursuant to ORS 368.346.
	Phipps Lane was created as a public street by the plat of Glendale Park in 1953. The portion of Phipps Lane proposed for vacation is a 60-foot wide right of way, 168 feet in length, lying north of Glendale Avenue (exhibits attached). It is a dead-end street, has never been developed, and serves no public purpose.
	This right-of-way is covered with grass and brush and has a well beaten foot path through it, which is used by people as an access route from Glendale Avenue to the Courthouse Athletic Club property by means of two openings cut through the fence at the north end of the right-of-way. The location is the site of numerous calls to the Marion County Sheriff's Office for response. There appears to be no evidence of past street construction existing and a search by the Surveyor's Office reveals no record of any previous vacation or abandonment of this right of way. If the vacation of this right of way is granted, the property would be vested to the property owners to the east and west of the right-of-way. No utilities exist within the public right of way that would require a utility easement.
Financial Impacts:	There are no fiscal impact by initiating the proceedings to vacate a portion of Phipps Lane NE.
Impacts to Department & External Agencies	Vacation of the right-of-way is expected to reduce the frequency of response calls to this location by the Marion County's Sheriff's Office. There are no other impacts to county departments or external entities.
Options for Consideration:	1. Approve the vacation of the north end of Phipps Lane NE, north of Glendale Avenue NE. 2. Do not approve the vacation at this time.
Recommendation:	Public Works recommends the board of commissioners approve the vacation of the north end of Phipps Lane NE, north of Glendale Avenue NE.
List of attachments:	Order No. 19-032 Notice Affidavit Location Maps and Plat Photos Recording Cover Sheet, Board Order with Exhibits A and B



Presenter:

Kent Inman, County Surveyor

Copies of completed paperwork sent to the following: (Include names and e-mail addresses.)

Copies to:

Kent Inman - kinman@co.marion.or.us

BEFORE THE BOARD OF COMMISSIONERS

FOR MARION COUNTY, OREGON

In the matter of receiving the road officials) report and scheduling a hearing to vacate a) portion of Phipps Lane NE.)

ORDER No. 19-032

This matter came before the Marion County Board of Commissioners at its regularly scheduled public meeting on Wednesday, February 27, 2019.

WHEREAS, the Marion County Board of Commissioners adopted resolution 19R-2

initiating the road vacation process for a portion of Phipps Lane NE, north of Glendale

Avenue NE; and

WHEREAS, resolution 19R-2 required the Director of the Department of Public Works to prepare and file with the board a written report describing the ownership and uses of the portion of Phipps Lane proposed to be vacated, and an assessment of whether the vacation would be in the public interest pursuant to ORS 368.346; and

WHEREAS, the Director of the Department of Public Works has completed the report contemplated in resolution 19R-2; and

WHEREAS, the board wishes to receive the report and schedule a public hearing on the proposed road vacation on March 27, 2019; now, therefore,

- 1. IT IS HEREBY ORDERED that the Marion County Board of Commissioners receives the road officials report attached to this order as Exhibit A.
- IT IS FURTHER ORDERED that a public hearing be scheduled for March 27,
 2019, before the Marion County Board of Commissioners for the purpose of
- ////
- ||||
- ////

considering the proposed vacation of a portion of Phipps Lane NE, north of

Glendale Avenue NE, pursuant to ORS 368.346.

DATED at Salem, Oregon, this 37 th day of February 2019.

MARION COUNTY BOARD OF COMMISSIONERS

Chair

Commissioner

Commissioner

ROAD OFFICIALS REPORT

VACATION OF A PUBLIC RIGHT OF WAY WITHIN GLENDALE PARK SUBDIVISION

CLERK'S FILE: 5787 February 21, 2019 Prepared by: Kent Inman

On February 13, 2019, Resolution Number 19R-2 was adopted by the Marion County Board of Commissioners to initiate the proceedings to vacate the dead end portion of Phipps Lane NE north of Glendale Avenue NE and directed the Public Works Director to file this report as required by Oregon Revised Statute 368.346.

The portion of Phipps Lane NE proposed to be vacated was created and dedicated to the public as a public right-of-way by the plat of Glendale Park Subdivision in 1953. This portion of Phipps Lane is located between Lot 18 and Lot 19 and north of Glendale Avenue NE as depicted on the Glendale Park subdivision plat. It is 60 feet wide and 168 feet in length. The dead end portion north of Glendale Avenue NE is undeveloped, except for a walking path leading to a fenced private property, was never constructed, and currently serves no practical purpose to the public. A call history provided by the Marion County Sheriff lists 38 calls received in 2018 from the three property owners adjoining the dead end portion of Phipps Lane NE. The common call types included burglary, drugs, graffiti, intoxication, noise, stolen vehicle, suspicious person, suspicious vehicle, theft, and trespass.

A search of the Surveyor's Office records reveals no record of any previous vacation or abandonment of this right-of-way

There are no utilities that would need to be protected by easements if the right-of-way is vacated.

Upon review of this proposed right-of-way vacation, the Planning, Land Development & Permits, and the Traffic Engineering sections have no objections to this vacation, if approved.

If the vacation of this right-of-way is granted, the property would be vested to the property owners to the east and west, as outlined in ORS 368.366, by extending the property owners boundary to the center of the vacated property.

The Public Works Director has determined that the vacation of this public right-of-way would be in the public interest, as this right-of-way has never been developed for public use and is a source of citizen complaints.

BEFORE THE BOARD OF COUNTY COMMISSIONERS FOR THE COUNTY OF MARION, STATE OF OREGON

In the Matter of the Vacation of a portion Phipps Lane

) AFFIDAVIT) CLERK'S FILE 5787

State of Oregon) ss: County of Marion)

I, Kent R. Inman, depose and say that I caused to be hand delivered, notice that a public hearing has been set for March 27, 2019, at 9:30 a.m., to consider the vacation of the dead end portion of Phipps Lane, north of Glendale Avenue to all adjacent property owners and interested parties at least 30 days prior to said public hearing, in accordance with ORS 368.406.

I also depose and say that I posted 4 notices (a copy of which is attached hereto) to inform the public of the aforementioned matter, as described in said notice. The notices were posted at least 20 days prior to said public hearing in accordance with ORS 368.411 in the following places in the vicinity of the proposed property to be vacated to wit:

1. At the north end of the dead end portion of Phipps Lane.

2. At the south end of the dead end portion of Phipps Lane, north of Glendale Avenue.

3. On the south side of Devonshire Court approximately 500 feet east of Lancaster Drive.

4. At the southeast intersection of Lancaster Drive and Glendale Avenue.

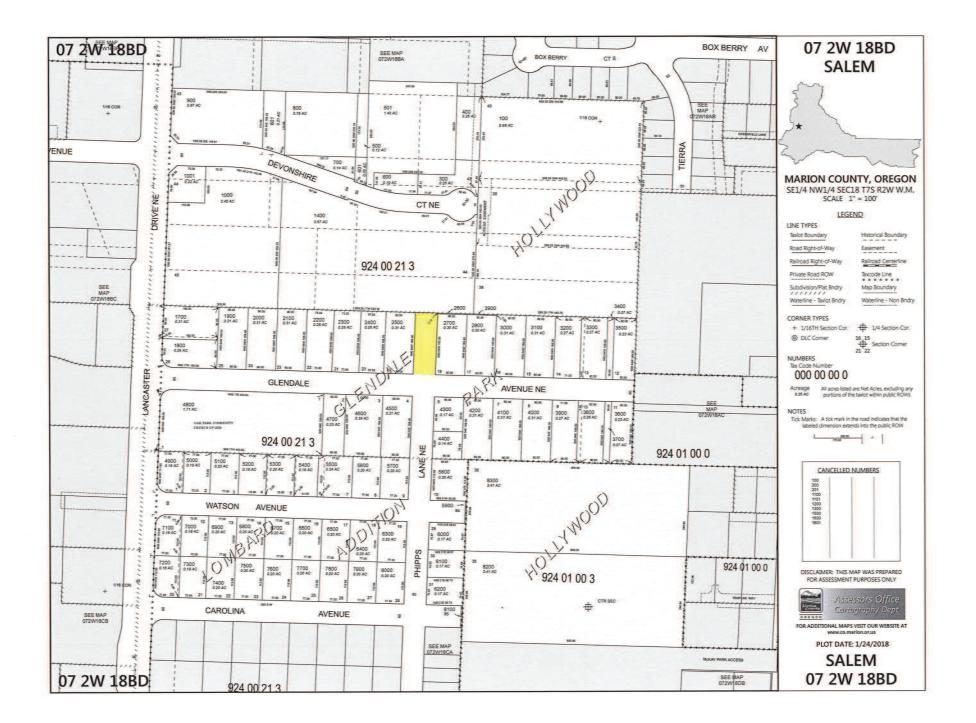
That each said notice was posted in a conspicuous public place in plain view of the public on March 06, 2019.

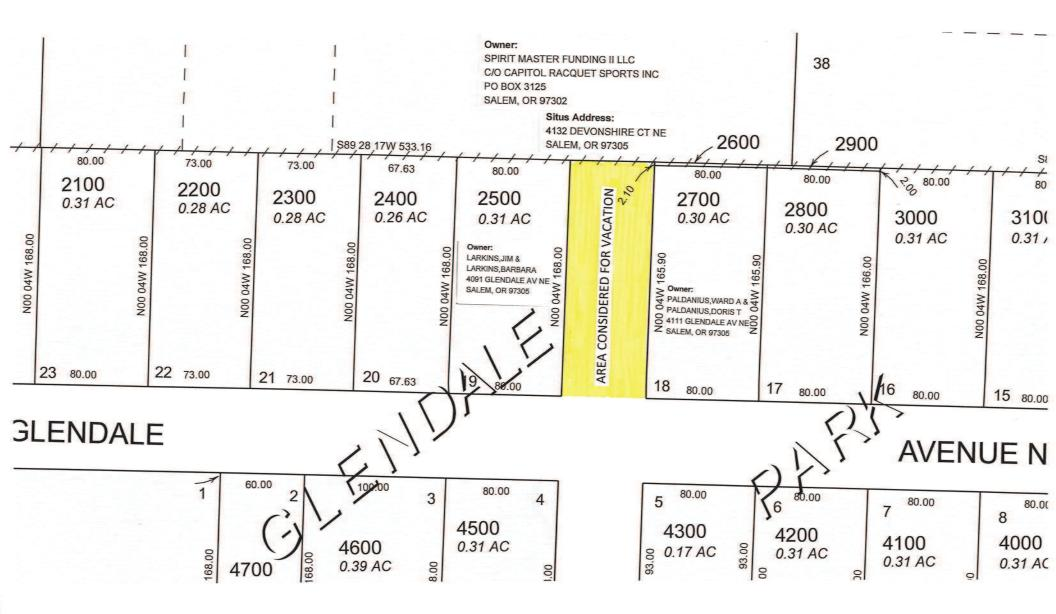
I also depose and say that I caused said public notice to be published in the Statesman Journal on March 8, 2019 and March 18, 2019, in accordance with ORS 368,416.

Dated this $\underline{/8^{Th}}$ day of <u>march</u>, 2019.

Subscribed and sworn to before me this $\frac{187}{March}$ day of <u>March</u>, 2019 by Kent R. Inman.

<u>Laura Lee Marcus</u> Notary Public for Oregon My Commission Expires <u>March 23</u>, 2019





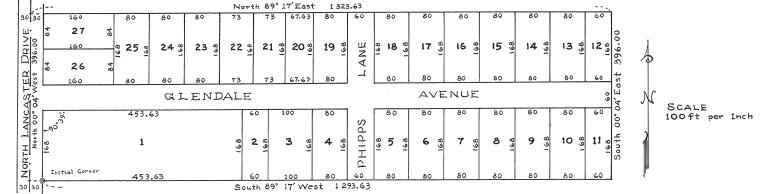
VOL 17 PAGE 19 17/19

E N RK G L A

RESUBDIVISION OF LOT 46 AND FRACTION OF LOTS 37, 38, AND 45 HOLLYWOOD, MARION COUNTY, OREGON

RESTRICTIONS All structures shall be set-

back 30 feet from Glendale Ave. No structure shall have less than 900 square feet of floor area exclusive of garage. Side Line setback shall be 5 feet.



SURVEYOR'S CERTIFICATE

I. Melvin G. Propp. being first duly sworn depose and say, that I have surveyed and marked with proper monuments the land hereon shown as "Glendale Park" and which is described as follows:

Beginning at the Initial Corner which is North 00° 04' West 3568.08 feet and North 89° 17' East 30.00 feet from the Southeast corner of Towner Savage Donation Land Claim No 37 in Section 18, in Township 7 South, Range 2 West of the Willamette Meridian in Marion County, Oregon: running thence South 89° 17' West 30.00 feet; thence North 00° 04 West 396.00 feet; thence North 89° 17 East 1323.63 feet; thence South 00° 04 East 396.00 feet; thence South 89° 17' West 1293.63 feet to the place of beginning, containing 12.03 acres of land.

All lot corners are marked with iron pipe or iron bars. The Initial corner is a 2 inch galvanized iron pipe set 6 inches below the surface of the ground.

DEDICATION KNOW ALL MEN BY THESE PRESENTS:

That the First Church of God, a Corporation duly incorporated and existing under the laws of the State of Oregon, and by its officers herein undersigned, being the owner of the land described in the surveyor's certificate hereon made and desiring to dispose of the same in lots, has caused the same to be surveyed and platted, the name to be known as "Glendale Park" and does dedicate to the public use forever the streets as shown on the plat hereon and does certify that all taxes and assessments levied against said land have been paid in full. In witness whereof the First Church

of God pursuant to a resolution by its board of directors has caused its corporated seal to be affixed and these presents to be subscribed by its chairman, Vice chairman Secretary and Treasurer this 7. . . . day of December . . 1953.

chairman De Sart

State of Oregon SS

On this 7th day of . December . 1953 personally came before me, a notary public in and for said county and state the within named officers of said corporation, Earl DeSart, Chairman, J. E. VanLydegraf, Vice Chairman, I. D. Knox, Secretary, and Jane Weinberg, Treasurer, to me personally known to be the identical persons describe in and who executed the above instrument freely and voluntairly for the uses and purposes therein named without fear or compulsion from anyone

Witness my hand and seal this ?" day of December . 1953 E.E. Bristol

Notary Public for Oregon My Commission expires: Nov. 3, 1957.

The Above plat is hereby approved . W. W. Rocebraugh President of Salem, Oregon Flanning and Zoning Commission

County Surveyor RECORDERS CERTIFICATE

State of Oregon }SS County of Marion }SS I, Herman Wm. Lanke, County Recorder for said county and state do bereby certify that the within plat was received and duly indi the within plat was received and duly recorded by me in Marion County Records in book of town plats volume. [7...page.(2... on this 21?.. day of . Becember. 1953 at 3:30 d.M. Desman Jerry Recorder County Recorder



State of Oregon }SS County of Marion }SS I. R. Shelton, county assessor and Rex t.R. Sherton, county Judge, and R.L. Rogers and Roy J. Rice, county commissioners for Marion County, Oregon do hereby approve the within plat and dedication which are in

due and legal form I. Shelton. County Assessor Thy Hattley 0 0 In 0 Commissioner Kogett Commissioner N. C. Matteon Clerk



MELVIN G. P. J.P. 3 4

Subscribed and sworn to before me this 7th day of December 1953 REGISTION



Melvin & Propp

My Commission Expires Nov. 3 1957





Phipps Lane north of Glendale Street



Phipps Lane south of Glendale Street



RECORDING COVER SHEET

THIS COVER SHEET HAS BEEN PREPARED BY THE PERSON PRESENTING THE ATTACHED INSTRUMENT FOR RECORDING (ORS 205.234). ANY ERRORS IN THIS COVER SHEET DO NOT AFFECT THE TRANSACTIONS CONTAINED WITHIN THE DOCUMENT.

A. Names of the Transactions described in the attached instrument:

Right of Way Vacation Order

B.	Names of First Parties:	Marion County	
	Names of Second Parties:	Jim and Barbara Larkins Ward A. and Doris T. Paldanius	

- C. Consideration Paid: (if applicable): N/A
- D. Lien or Satisfaction Amount: (if applicable): N/A
- E. Until a change is requested, all tax statements shall be sent to the following address:

Vacated right of way being attached to existing tax accounts. No separate statement required.

F. Name and address of person authorized to receive the instrument after recording:

Kent Inman, PLS, County Surveyor Marion County Department of Public Works 5155 Silverton Road NE Salem, Oregon 97305

BEFORE THE BOARD OF COMMISSIONERS FOR MARION COUNTY OREGON

In the Matter of Vacating the Dead End Portion) of Phipps Lane NE, North of Glendale Avenue) Public Works NE, Within the Glendale Park Subdivision

) Clerk's File # 5787

ORDER

This matter came before the board of commissioners at a public meeting conducted on March 27, 2019; and

WHEREAS, Resolution Number 19R-2 was adopted by the board of commissioners on February 13, 2019, initiating the proceedings to vacate the dead end portion of Phipps Lane, north of Glendale Avenue, and directed the Director of Public Works to prepare a written report as required by ORS 368.346; and

WHEREAS, on February 27, 2019, the board of commissioners received the written report from the Director of Public Works and set the date for the public hearing to be March 27, 2019, in Order Number 19-032 as required by ORS 368.346; and

WHEREAS, the board conducted a public hearing on the proposed vacation on March 27, 2019, and has considered all testimony given at the hearing, all materials presented by staff, and those providing written testimony; now therefore

IT IS HEREBY ORDERED that, the dead end portion of Phipps Lane, north of Glendale Avenue, as described on the attached Exhibit "A" and depicted on the attached Exhibit "B," be vacated and that said vacated property shall vest to Jim and Barbara Larkins, and Ward A. and Doris T. Paldanius, pursuant to ORS 368.366.

IT IS FURTHER ORDERED that no costs resulting from this vacation shall be assessed; that the County Surveyor shall mark related plats, as required by ORS 271.230; and that copies of this order shall be filed with the Marion County Clerk, Surveyor, and Assessor.

Dated this day of _____, 2019.

BOARD OF COMMISSIONERS

Chair

Commissioner

Commissioner

EXHIBIT A

A portion of Phipps Lane created and dedicated to the public in the plat of Glendale Park, recorded in Volume 17, Page 19 of the Marion County, Oregon, Book of Town Plats, said portion being described as follows:

That portion of Phipps Lane located between the extension of the north right of way line of Glendale Avenue and the north line of said plat

REGISTERED PROFESSIONAL LAND SURVEYOR Mille 19Ar OREGON JULY 13, 2004 KENT RYAŃ INMAN 60050LS

EXPIRES <u>6/30/19</u>

